199.15 ACRES HUTCHINSON COUNTY LAND

- WEDNESDAY, MARCH 29TH AT 10:30AM -



"We Sell The Earth And Everything On It!"
800.251.3111 | Marion, SD | WiemanAuction.com
Wieman Land & Auction Inc., 44628 SD HWY 44, Marion SD 57043



199.15 ACRES OF HUTCHINSON COUNTY LAND AT AUCTION

We will offer the following farmland at auction at the Wieman Auction Facility at 44628 SD Hwy 44, Marion SD, 1 South & ½ West of Marion SD on

WEDNESDAY, MARCH 29TH 10:30 AM

PROPERTY LOCATION: From Meridian Corner, Jct. Hwy 18 & 81, 3 miles South to 289th St. & 1 mile West

Auctioneer Note: You are invited to view these tracts at your convenience. Visit our website www.wiemanauction.com for drone footage and buyer's info packet or feel free to call 605-648-3111 and we will mail a packet to you. Auction will be held at the Wieman Auction Facility near Marion, SD. Come prepared to buy!

TRACT # 1 - 80 Acres - Tillable - Molan Township

This tract consists of 80 acres (+/-) of unimproved farmland. The FSA Office reports 77.24 acres tillable and the balance in low lying area and road right of way. The predominate soil types are Clarno-Ethan-Bonilla Loams, Ethan-Betts Loams, and Tetonka & Whitewood Silty Clay Loams. This tract lays gently rolling and carries a soil productivity rating of 65.2. This tillable tract would make an excellent add on unit for farmer or investor. **LEGAL:** The E ½ of NW ¼ in Section 27-97-56, Hutchinson County, South Dakota.

TRACT # 2 - 119.15 Acres – Mix of Tillable & Pasture – Molan Township

Tract is located just east of Tract # 1 This tract consists of 119.15 acres (+/-) of unimproved farmland. The FSA Office reports 93.76 acres tillable and the balance in pasture/grassland and road right of way. The improved acreage (Tracts 1 & 2) is not included with this property. See the auction packet for more details. The predominate soil types are Clarno-Ethan Bonilla Loams, Ethan-Betts Loam, Clarno Loam, Tetonka Silty Clay Loam, and Tetonka & Whitewood Silty Clay Loam. This tract is gently rolling and carries a soil productivity rating of 64.4.

LEGAL: The NE ¼ less Tracts 1 & 2 of Hertz Addition in Section 27-97-56, Hutchinson County, South Dakota.

TRACT # 3 199.15 Acres – Combination of Tracts 1 & 2

The annual real estate taxes are \$3,689.42.

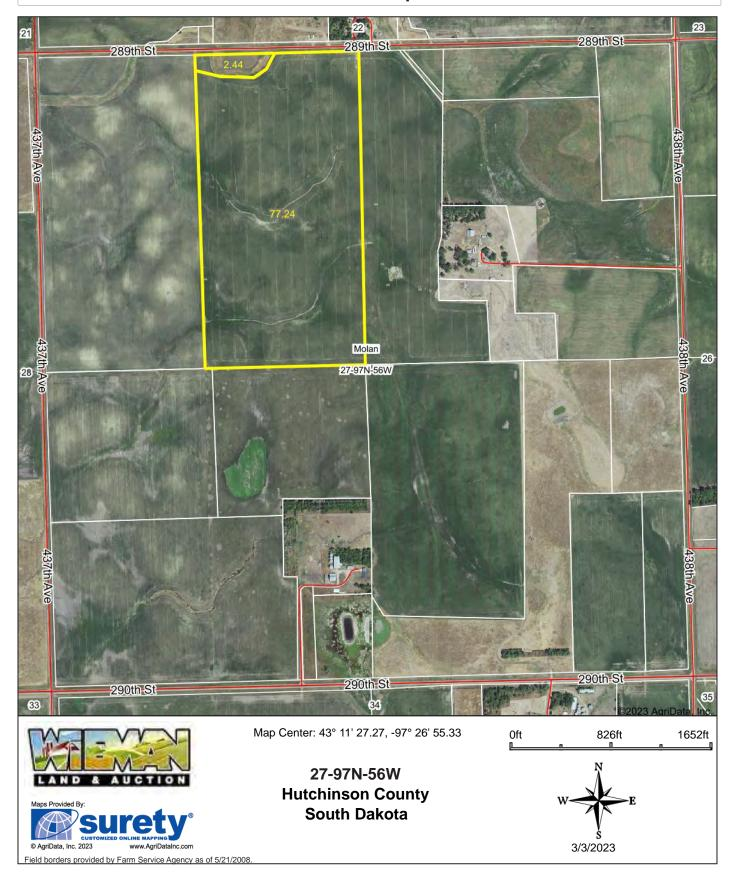
TERMS: Cash Sale with a 10% nonrefundable down payment on sale day and the balance on or before May 12, 2023. A Warranty Deed will be provided. Title Insurance to be utilized with cost split 50/50 between buyer and seller. Buyer will receive possession for the 2023 crop year on sale day and full possession at closing for 2023 crop year. Seller will pay all 2022 RE Taxes due in 2023. Buyer will be responsible for all the 2023 taxes due in 2024. Sold subject to confirmation by the owner. Wieman Land & Auction Co., Inc. is representing the seller in this transaction.

SUBMARINE PARTNERS, LLP - OWNER

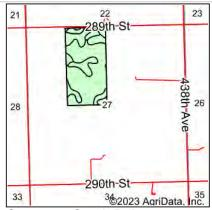
Wieman Land & Auction Co., Inc.
Marion SD 800-251-3111
Rich, Kevin, Mike, Ryan & Derek Wieman,
Ron Leitheiser & Nathan Timmermans, RE Brokers

Gary Ward Closing Attorney Viborg, SD 605-326-5282

Aerial Map



Soils Map Te CnC Tw CdB



State: South Dakota
County: Hutchinson
Location: 27-97N-56W

Township: Molan
Acres: 79.68
Date: 3/3/2023







Soils data provided by USDA and NRCS.

Area	Area Symbol: SD602, Soil Area Version: 24									
Code	Soil Description	Non-Irr Class *c	Irr Class *c	Productivity Index						
CnC	Clarno-Ethan-Bonilla loams, 2 to 9 percent slopes	IIIe		69						
EtC2	Ethan-Betts loams, 6 to 9 percent slopes, eroded	12.15	15.2%	Vle		49				
Tw	Tetonka and Whitewood silty clay loams	7.82	9.8%	IVw		73				
Te	Tetonka silt loam, 0 to 1 percent slopes	4.45	5.6%	IVw		56				
CdB	Clarno loam, 2 to 6 percent slopes	2.21	2.8%	lle		82				
EtD	Ethan-Betts loams, 9 to 15 percent slopes	1.63	2.0%	Vle		30				
CeB	Clarno-Davison loams, 2 to 4 percent slopes	0.23	0.3%	lle	Ille	79				
		3.64	*-	65.2						

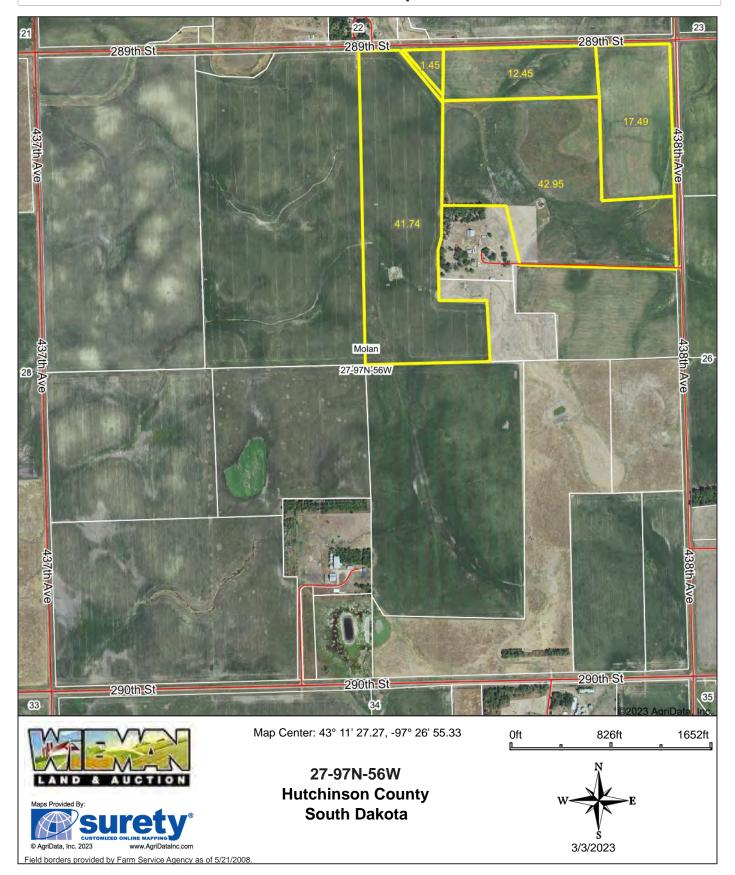
©2023 AgriData, Inc.

CnC

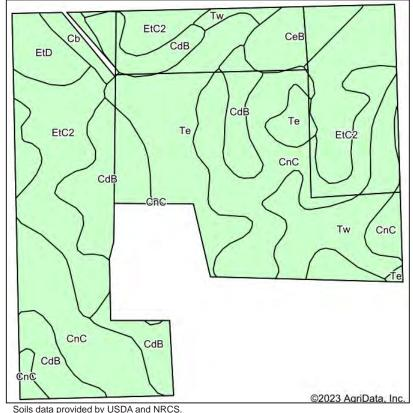
^{*}c: Using Capabilities Class Dominant Condition Aggregation Method

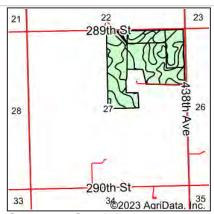
^{*-} Irr Class weighted average cannot be calculated on the current soils data due to missing data.

Aerial Map



Soils Map





State: South Dakota Hutchinson County: Location: 27-97N-56W

Township: Molan Acres: 116.08 Date: 3/3/2023





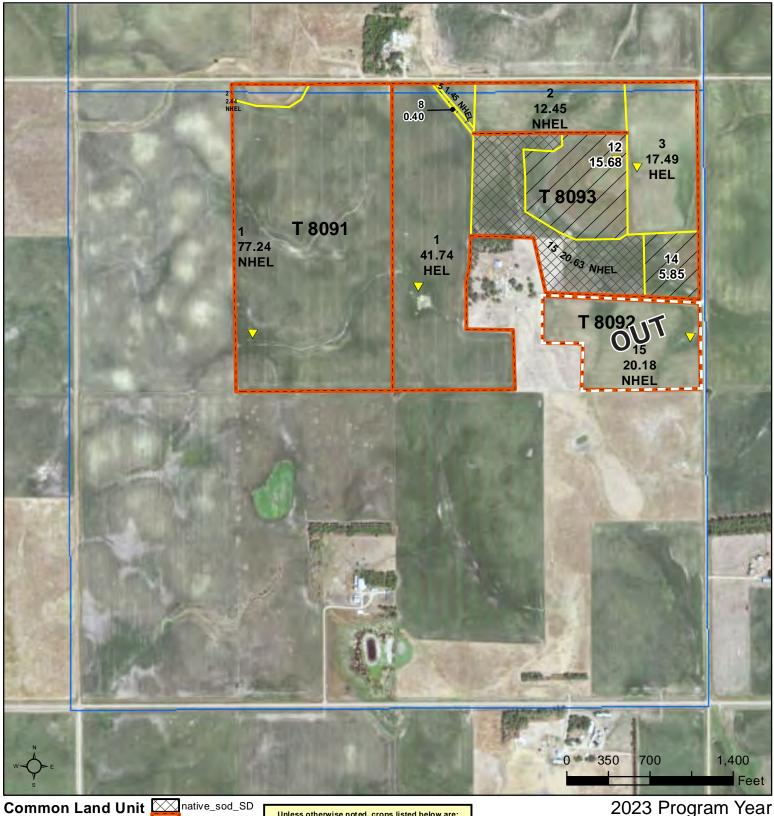


30115	data provided by OSDA and NRCS.	- , ig.,,			S		
Are	a Symbol: SD602, Soil Area Version: 24						
Code	Soil Description	Acres	Percent of field	Non-Irr Class *c	Irr Class *c	Productivity Index	
CnC	Clarno-Ethan-Bonilla loams, 2 to 9 percent slopes	33.56	28.9%	Ille			69
EtC2	Ethan-Betts loams, 6 to 9 percent slopes, eroded	23.57	20.3%	Vle			49
CdB	Clarno loam, 2 to 6 percent slopes	21.28	18.3%	lle			82
Те	Tetonka silt loam, 0 to 1 percent slopes	15.88	13.7%	IVw			56
Tw	Tetonka and Whitewood silty clay loams	11.05	9.5%	IVw			73
CeB	Clarno-Davison loams, 2 to 4 percent slopes	5.12	4.4%	lle	IIIe		79
EtD	Ethan-Betts loams, 9 to 15 percent slopes	3.86	3.3%	Vle			30
Cb	Bon loam, channeled, 0 to 2 percent slopes, frequently flooded	1.76	1.5%	VIw			34
		Wei	ghted Average	3.76	*-		64.5

^{*}c: Using Capabilities Class Dominant Condition Aggregation Method *- Irr Class weighted average cannot be calculated on the current soils data due to missing data.



Turner County, South Dakota



Common Land Unit

/ / Non-Cropland Cropland

Tract Boundary **PLSS**

Unless otherwise noted, crops listed below are: Non-irrigated Intended for Grain Corn = Yellow Producer initial Soybeans = Common

Wheat - HRS or HRW Sunflowers = Oil or Non

Map Created February 17, 2023

Farm 10298

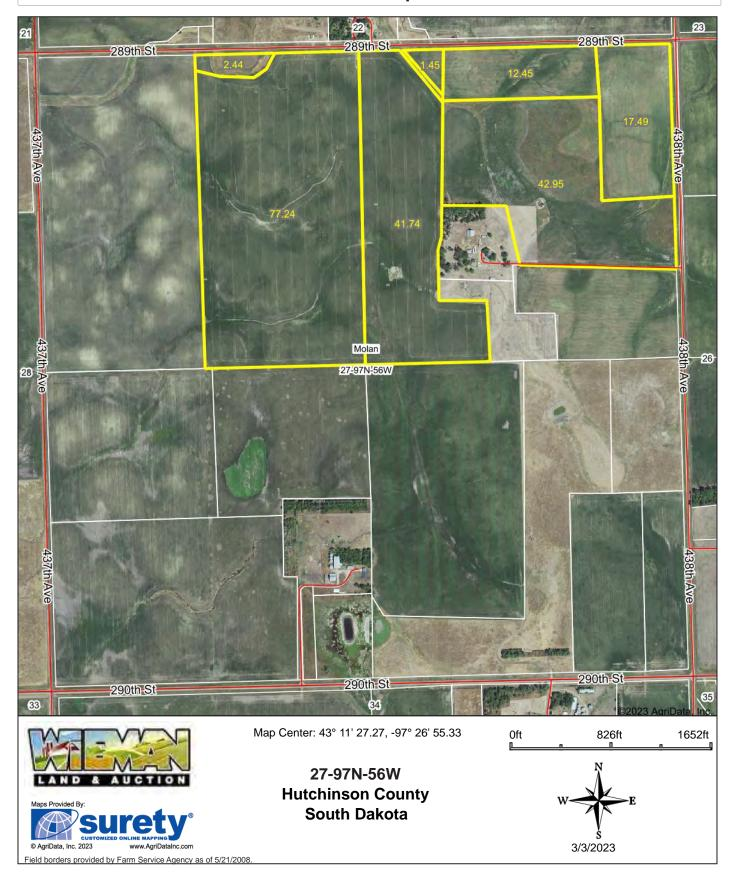
Wetland Determination Identifiers

- Restricted Use
- Limited Restrictions
- **Exempt from Conservation** Compliance Provisions

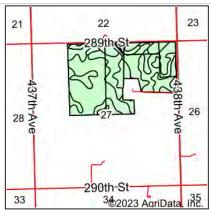
27-97N-56W-Hutchinson

United States Department of Agriculture (USDA) Farm Service Agency (FSA) maps are for FSA Program administration only. This map does not represent a legal survey or reflect actual ownership; rather it depicts the information provided directly from the producer and/or National Agricultural Imagery Program (NAIP) imagery. The producer accepts the data 'as is' and assumes all risks associated with its use. USDA-FSA assumes no responsibility for actual or consequential damage incurred as a result of any user's reliance on this data outside FSA Programs. Wetland identifiers do not represent the size, shape, or specific determination of the area. Refer to your original determination (CPA-026 and attached maps) for exact boundaries and determinations or contact USDA Natural Resources Conservation Service (NRCS).

Aerial Map



Soils Map EtC2 EtC2 CdB



State: South Dakota County: Hutchinson Location: 27-97N-56W

Township: Molan Acres: 195.76 Date: 3/3/2023







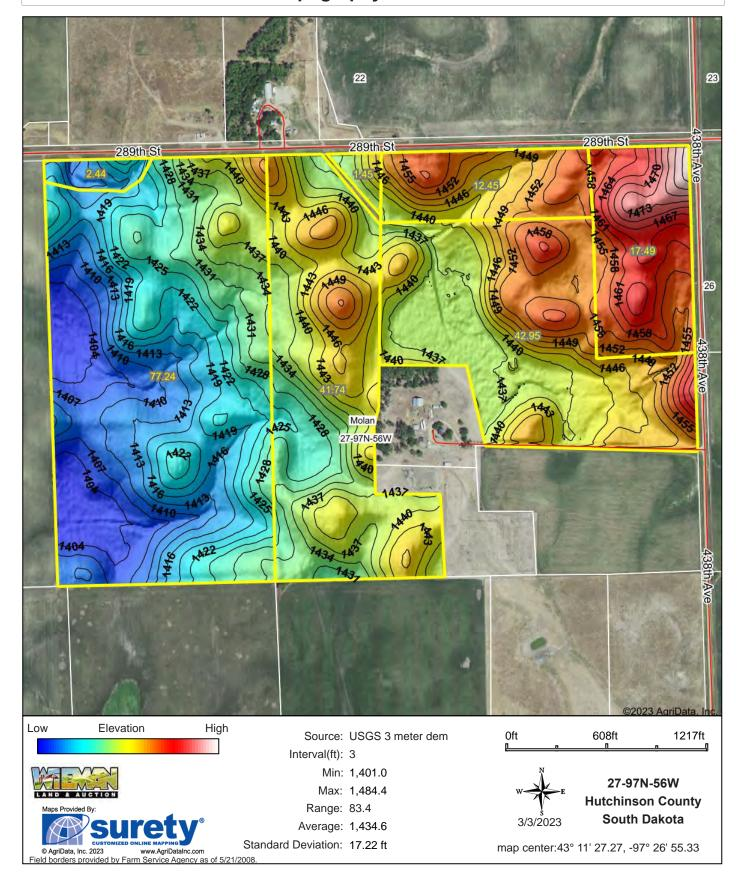
Soils data provided by USDA and NRCS

Solis	data provided by USDA and NRCS.	e Agribata, inc. 2020	www.Agribe	atamo.com	S						
Area	Area Symbol: SD602, Soil Area Version: 24										
Code	Soil Description	Acres	Percent of field	Non-Irr Class *c	Irr Class *c	Productivity Index					
CnC	Clarno-Ethan-Bonilla loams, 2 to 9 percent slopes	84.76	43.3%	Ille			69				
EtC2	Ethan-Betts loams, 6 to 9 percent slopes, eroded	35.72	18.2%	Vle			49				
CdB	Clarno loam, 2 to 6 percent slopes	23.49	12.0%	lle			82				
Те	Tetonka silt loam, 0 to 1 percent slopes	20.33	10.4%	IVw			56				
Tw	Tetonka and Whitewood silty clay loams	18.87	9.6%	IVw			73				
EtD	Ethan-Betts loams, 9 to 15 percent slopes	5.48	2.8%	Vle			30				
CeB	Clarno-Davison loams, 2 to 4 percent slopes	5.35	2.7%	lle	Ille		79				
Cb	Bon loam, channeled, 0 to 2 percent slopes, frequently flooded	1.76	0.9%	VIw			34				
	*_		64.8								

©2023 AgriData, Inc.

^{*}c: Using Capabilities Class Dominant Condition Aggregation Method *- Irr Class weighted average cannot be calculated on the current soils data due to missing data.

Topography Hillshade



NOT TO DECRYPRATOR FOR HIGHLIGHT TRACES ONLY



SOUTH DAKOTA

Form: FSA-156EZ

TURNER

United States Department of Agriculture Farm Service Agency

See Page 3 for non-discriminatory Statements.

Abbreviated 156 Farm Record

FARM: 10298

Prepared: 3/2/23 7:38 AM CST

Crop Year: 2023

Operator Name : SUBMARINE PARTNERS LLP

CRP Contract Number(s) : None
Recon ID : None

Transferred From : 2021-46-067-0011556

ARCPLC G/I/F Eligibility : Eligible

	Farm Land Data										
Farmland	Cropland	DCP Cropland	WBP	EWP	WRP	GRP	Sugarcane	Farm Status	Number Of Tracts		
215.55	193.62	193.62	0.00	0.00	0.00	0.00	0.0	Active	3		
State Conservation	Other Conservation	Effective DCP	Cropland	Double (Cropped	CRP	MPL	DCP Ag.Rel. Activity	SOD		
0.00	0.00	193.6	2	0.0	00	0.00	0.00	0.00	20.63		

Crop Election Choice								
ARC Individual ARC County Price Loss Coverage								
None	WHEAT, CORN, SOYBN	None						

DCP Crop Data									
Crop Name	Base Acres	CCC-505 CRP Reduction Acres	PLC Yield	HIP					
Wheat	4.50	0.00	29						
Corn	82.56	0.00	104	0					
Soybeans	48.32	0.00	30	0					

TOTAL 135.38 0.00

NOTES

Tract Number : 8091

Description: ENW 27-97-56

FSA Physical Location : SOUTH DAKOTA/HUTCHINSON
ANSI Physical Location : SOUTH DAKOTA/HUTCHINSON

BIA Unit Range Number :

HEL Status : NHEL: No agricultural commodity planted on undetermined fields

Wetland Status : Tract contains a wetland or farmed wetland

WL Violations : None

Owners : SUBMARINE PARTNERS LLP

Other Producers : None Recon ID : None

	Tract Land Data										
Farm Land	Cropland	DCP Cropland	WBP	EWP	WRP	GRP	Sugarcane				
79.68	79.68	79.68	0.00	0.00	0.00	0.00	0.0				

SOUTH DAKOTA

Form: FSA-156EZ

TURNER

United States Department of Agriculture Farm Service Agency

Abbreviated 156 Farm Record

FARM: 10298

7:38 AM CST **Prepared**: 3/2/23

Crop Year: 2023

Tract 8091 Continued ...

State Conservation	Other Conservation	Effective DCP Cropland	Double Cropped	CRP	MPL	DCP Ag. Rel Activity	SOD
0.00	0.00	79.68	0.00	0.00	0.00	0.00	0.00

DCP Crop Data								
Crop Name	Crop Name Base Acres CCC-505 CRP Reduction Acres							
Wheat	4.50	0.00	29					
Corn	41.30	0.00	104					
Soybeans	12.00	0.00	27					

TOTAL 57.80 0.00

NOTES

Tract Number

Description : NE 27-97-56 LESS TRACT 1 & FIELD 15

: SOUTH DAKOTA/HUTCHINSON **FSA Physical Location** : SOUTH DAKOTA/HUTCHINSON **ANSI Physical Location**

BIA Unit Range Number

HEL Status : HEL field on tract. Conservation system being actively applied

Wetland Status Tract contains a wetland or farmed wetland

WL Violations : None

: SUBMARINE PARTNERS LLP Owners

Other Producers : None Recon ID : None

	Tract Land Data										
Farm Land	Cropland	DCP Cropland	WBP	EWP	WRP	GRP	Sugarcane				
115.69	93.76	93.76	0.00	0.00	0.00	0.00	0.0				
State Conservation	Other Conservation	Effective DCP Cropland	Double Cropped	CRP	MPL	DCP Ag. Rel Activity	SOD				
0.00	0.00	93.76	0.00	0.00	0.00	0.00	20.63				

DCP Crop Data								
Crop Name Base Acres CCC-505 CRP Reduction Acres PLC Yield								
Corn	32.34	0.00	104					
Soybeans	28.46	0.00	31					

TOTAL 60.80 0.00

NOTES

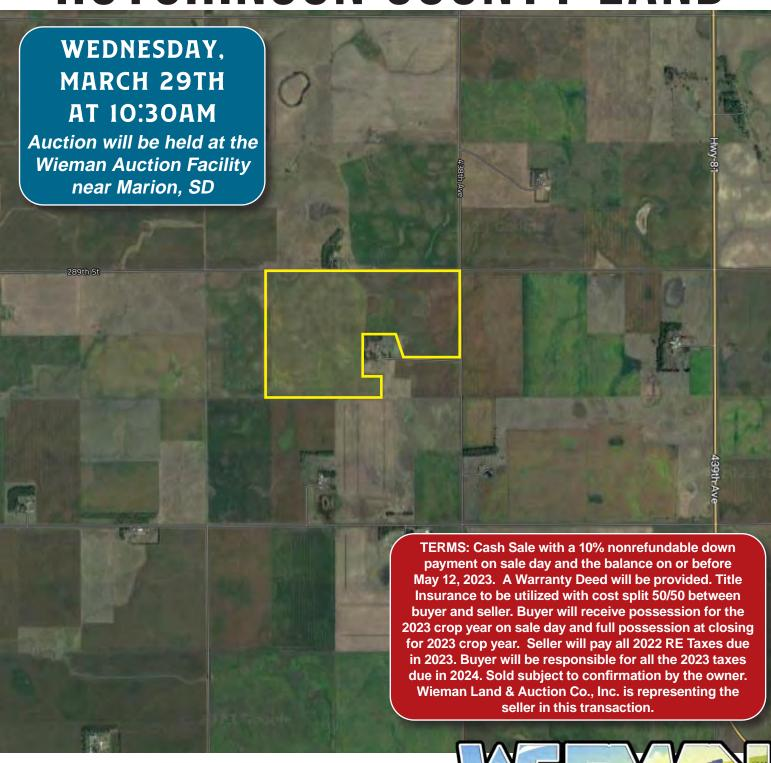








199.15 ACRES HUTCHINSON COUNTY LAND



"We Sell The Earth And Everything On It!"
800.251.3111 | Marion, SD | WiemanAuction.com
Wieman Land & Auction Inc., 44628 SD HWY 44, Marion SD 57043

